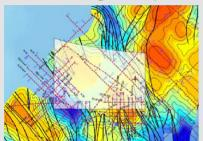


# Libya - Medina Bank GIS Exploration Adviser


## **Lynx Information Systems**

specializes in the provision of seismic data services, geophysical, and GIS services to the petroleum exploration industry. We offer a full range of services, regional GIS data packages and software solutions.

## **Data Package Samples:**



Two-way time interpreted grid (Top Miocene Unconformity)



Seismic profile through Area 003

#### For Further info contact us at:

### Lynx Information System Ltd

93-99 Upper Richmond Road Putney, London SW15 2TG United Kingdom

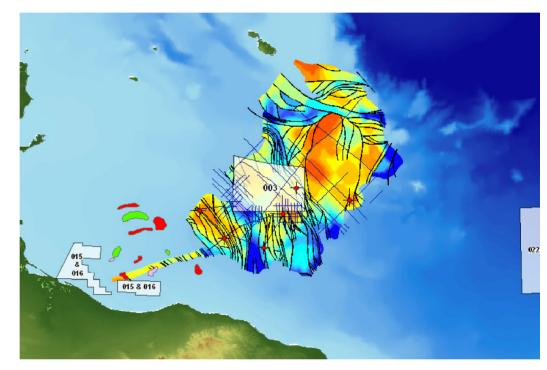
Phone: +44 (0) 20 8780 2634 Email: lynx@ynxinfo.co.uk Web: www.lynxinfo.co.uk

#### Lynx Information Systems Inc

16420 Park Ten Place

Suite 150

Houston, Texas 77084 United States of America Phone: 281 599 7226 Email: lynx@ynx-info.com Web: www.lynx-info.com

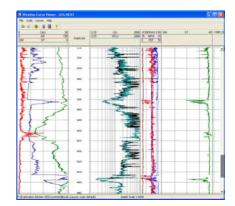


#### Overview

The Medina Bank study bounds the western flank of the Sirte Basin and encompasses the EPSA-IV (IV) bid round area 003 which is located in the Mediterranean Sea between the Island of Malta and the Libyan coast. The Bouri field is located 110 km south-west of Area 003 and produces oil & gas from Lower Eocene carbonates. This study includes 3000 km of seismic data and six digital wells (totalling just under 1 millon curved feet) together with several interpreted structure and isopach maps of the Top Miocene Unconformity and Pre-Miocene which are also available in ZMAP+ format for immediate loading to the workstation.

#### **Main Features**

- Digital seismic
- Digital wells
- = ... .. . . .
- Wells database
- Satellite imagery
- Elevation (SRTM)Bathymetry
- Gravity
- Structure and isopach grids
- Field Maps
- Concessions
- Fields Database
- Production Information



# **Data Packaging**

- Lynx GIS digital exploration data packages are organised into ArcGIS geodatabases, with each having its own map document (MXD).
- Each module comprises of pre-built map ready layers called 'spatial layers' (lyr) which can be incorporated into your existing GIS project or added to a new map document (MXD).